HOUSING OPPORTUNITIES IN THE MUNICIPALITY FOR EVERYONE **Planning & Zoning Commission Presentation** Monday, March 18, 2024 Assembly Sponsors: Daniel Volland, Anna Brawley, and Meg Zaletel

What is the **HOME Initiative**?

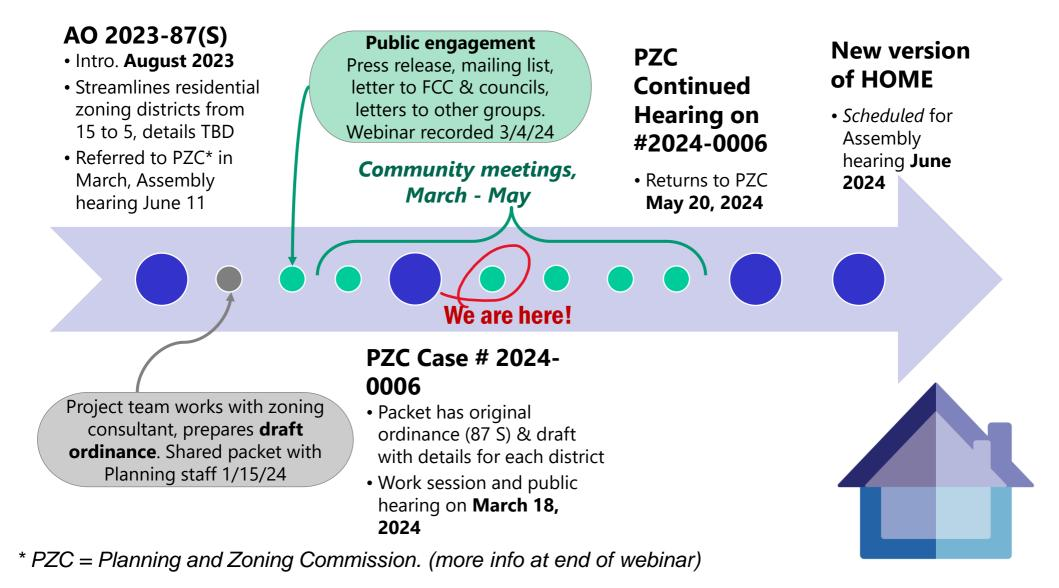
Predictable Residential Development By-Right.

AO 2023-87 proposes **streamlined residential zoning**, based on the **2040 Land Use Plan**'s land use designations.

Changes to be implemented through zoning: Title 21 in Municipal Code (AMC 21)



Timeline for HOME A0 2023-87(S)



Public Engagement So Far

Engagement to Date

- January: Initial meetings with Planning staff, prepare draft, public engagement plan
- February:
 - Press release for process, 2/12/24
 - Outreach to Federation of Community Councils and all councils, 2/20/24
- Sponsors' Webinar, 3/4/24
- Planning and Zoning Commission Work session & hearing, 3/18/24
- Meetings & Events so far:
 - ACDA Board, 3/6/24
 - Anchorage Homebuilders (AHBA), 3/6/24
 - Anchorage Chamber of Commerce Make it Monday, 3/11/24
 - Anchorage Chamber YPG, 3/12/24
 - Anchorage Chamber MAC, 3/13/24
 - North Star CC, 3/13/24
 - South Addition CC, 3/14/24

- Government Hill CC, 3/21/24
- Geotechnical Advisory Commission, 3/26/24
- Rabbit Creek CC (committee), 3/26/24
- Alaska Native Sisterhood, ANS Camp 87, 3/27/24
- Spenard CC, 4/3/24
- Future meetings:
 - Assembly Community & Economic Development Committee, 4/4/24
 - Sand Lake CC, 4/8/24
 - Federation of CCs, 4/17/24
 - Airport Heights CC, 4/18/24
 - Watershed & Natural Resource Advisory Commission, TBD
 - Federation of CCs forum, TBD
 - Turnagain CC committee, TBD
 - (Other councils, TBD)



HOME's Guiding Principles

2

3

Uphold the 2040 Land Use Plan (LUP) by consolidating district types consistent with LUP Land Use Designations.

Make the code **shorter**, **simpler**, and **focused on** the intent of the Comprehensive Plan & 2040 LUP.

Set baseline dimensions & policies of new zones using **less restrictive, more uniform** standards.

Keep the good, functional, low-cost parts of Title 21.

Adjust the code to be **more flexible** and **easier to update and administer.**

HOME helps implement Anchorage's 2040 Land Use Plan.

Figure 1-2. Vision, Plan, and Action





Excerpts from Anchorage 2040 Land Use Plan (2017)

Literature that supports Zoning Reform

The Impact of Zoning on Housing Affordability	"The bulk of the evidence examined indicates that zoning and other land use controls are responsible for prices in high-cost areas of the country. This indicates that restrictions on supply and new development, not just high demand for certain regions, are responsible for the housing affordability problems that do exist. The results also suggest that if housing affordability advocates are interested in reducing housing costs, they would do well to start with zoning reform, and not focus as much on public or subsidized construction programs."
"Land-Use Reforms and Housing Costs: Does Allowing for Increased Density Lead to Greater Affordability?" Reviewed in the article with the title: "Zoning Changes Have Small Impact on Housing Supply"	"Although the study won't settle the debate about how zoning reforms affect housing affordability, it does add to a growing body of research <u>that suggests zoning reforms</u> can play a small but meaningful role in increasing housing supply, says Freemark."
The effect of upzoning on house prices and redevelopment premiums in Auckland, New Zealand	"Notably, intensively developed properties decrease in value relative to similar dwellings that were not upzoned, showing that the large-scale upzoning had an immediate depreciative effect on pre-existing intensive housing."
Zoning and affordability: A reply to Rodriguez-Pose and Storper Interferencessedeste attraction/Adata Interferencessedeste attraction/Adata Interferencessedeste attraction/Interferencessed attractions/Interferencessed	"While uncertainties remain in the study of housing prices and land use regulation, neither theory nor evidence warrant dispensing with zoning reform, or concluding that it could only be regressive. Viewed in full, the evidence suggests that increasing allowable housing densities is an important part of housing affordability in expensive regions."
Zoning, Land-Use Planning, and Housing Affordability https://www.cato.org/policy-analysis/zoning-land-use- planning-housing-affordability.	"States and local municipalities can improve housing affordability without federal cash by reforming local zoning and land-use regulations. Reforms such as streamlining approval processes, making development by right, and reallocating state funds to cities reducing regulation provide benefits to <i>all</i> constituents. The benefits of reform include housing affordability, better job-to-worker matching, and improved economic growth."
Addressing Challenges to Affordable Housing in Land Use Law:	"While the causes of the national shortage of affordable housing are manifold, this Note focuses on the role that land use law, particularly zoning, plays in constraining the supply of affordable housing. Restrictive zoning rules, like single-family zoning, reduce the supply of land available for new housing, which in turn inflates the cost of new
Recognizing Affordable Housing as a Right https://harvardlawreview.org/print/vol-135/addressing- challenges-to-affordable-housing-in-land-use-law/	housing projects. And where zoning laws do permit the construction of higher-density housing, density-reducing regulations — such as height restrictions, minimum lot size requirements, prohibitions on accessory dwelling units (ADUs), or setback requirements — impair affordability by forcing each unit to bear a greater share of the cost of land. Removing these legal barriers is not likely to be sufficient to fully relieve the nation's severe housing shortage, and other policy solutions such as rent subsidies are likely to be more effective in addressing the role that factors like income inequality play in magnifying the impact of the shortage. However, legal reform remains critical to removing blockages to constructing additional affordable housing."
The invisible laws that led to America's housing crisis https://www.cnn.com/2023/08/05/business/single-family- zoning-laws/index.html	"Restrictive zoning has impacted housing supply and affordability. A 2021 study found that in San Francisco, the "zoning tax" — the amount land prices are artificially inflated due to restrictive residential zoning laws — was estimated at more than \$400,000 per house. In Los Angeles, New York City and Seattle, the zoning tax was up to \$200,000, the study found. It reached \$80,000 in Chicago, Philadelphia, Portland and Washington, D.C.

There is a growing body of evidence in the fields of city planning and urban economics, leading to the same conclusions:

1. **Restrictive zoning** and land use policies are part of our housing shortage problem.

2. **Relaxing zoning restrictions** to encourage housing development is part of the solution.

How can HOME help Anchorage's housing shortage?

- 1. Carries out intent of Comprehensive Plan & 2040 LUP:
 - "Variety of housing types and densities in safe, attractive neighborhoods"
 - *"Safe, pleasant, and distinctive neighborhoods responsive to the diverse needs of residents"*
- 2. Encourages "gentle density" in existing neighborhoods
- 3. Reduces physical restrictions on property development (more flexible dimensional standards)
- 4. Creates greatest opportunities for denser housing in our most dense existing zones (R3 & 3A, R4 & 4A)
- 5. Creates more opportunities for **by-right** housing development and reusing existing stock

2040 Land Use Plan Designations

76 Anchorage 2040 Land Use Plan

Figure 3-2. 2040 LUP and Zoning District Cross-Reference

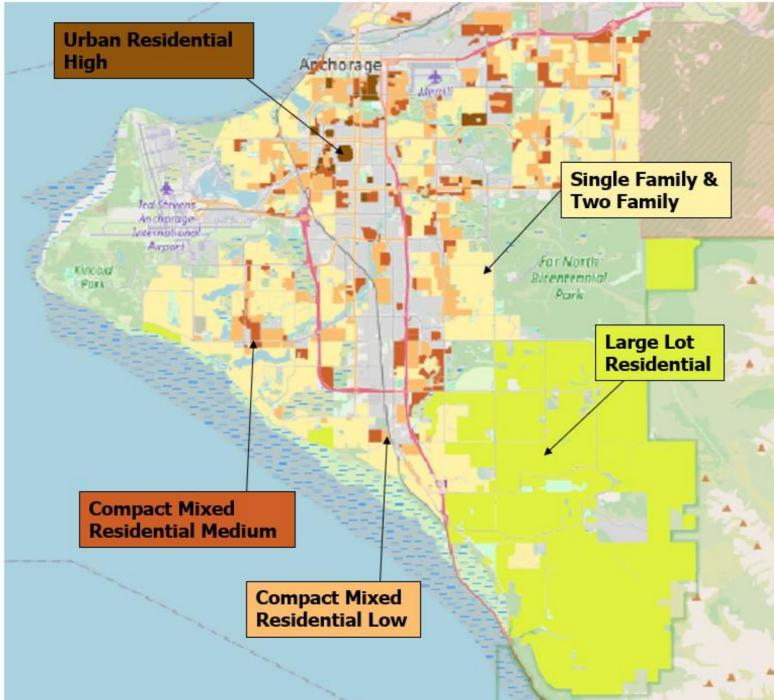
Types of Places	Land Use Designations	Potential Imple	ementation Zoning Districts as Established in Section 2							
Neighborhoods	Large-lot Residential	R-6, R-8, R-9, and R-10; R-7 where designated in HDP Map 2.1 Land Use Plan for 1-3 units per								
	Single-family and Two-family	R-1 and R-1A; R-2A and R-2D in attached and two-family areas.								
	Compact Mixed Residential-Low	R-2M; R-2D in transition areas	New compact housing district between R-2D and R-2M.							
	Compact Mixed Residential-Medium	dium R-3; R-2M in transition areas; New R-3A mixed-use variation of R-3 in "Residential Mixed-use Develo								
	Urban Residential–High	R-4; R-3 in transition areas; R-	4A in "Residential Mixed-use Development" areas.							
	Small-s ale commercial uses in the Neighborhood designations above	B-1A in existing locations or in ground-floor commercial space	new locations designated by a neighborhood or district plan; R-4 al within residential projects.	lows limited						
Centers	Neighborh. od Center	B-1A and B-1B; CCO overlay z Neighborhood Design" areas.	B-1A and B-1B; CCO overlay zone. Potential new form-based district or overlay zone in "Traditional Neighborhood Design" areas.							
	Town Center	B-3 and B-1B; CCO overlay zone. New form-based overlay or district. R-3 and new R-3A (mixed-use variation of R-3) also possible for housing sites.								
	Regional Commential Center	B-3 District.								
	City Center Typ	oes of Places	Land Use Designations	und failure 4A also						
Corridors	Commercial Corridor Ne	ighborhoods	Large-lot Residential							
	Main Street Corridor		Single-family and Two-family							
Open Spaces	Park or Natural Area		Compact Mixed Residential-Low							
	Other Open Space		Compact Mixed Reoldential Low							
			Compact Mixed Residential–Medium							
			Urban Residential–High							

HOME uses the 5 Land Use Designations to simplify zoning

Land Use Designation (2040 LUP)	Current Residential Zones (Title 21)
1. LLR – Large Lot Residential	R-6, R-7, R-8, R-9, R-10
2. STFR – Single Family and Two-Family Residential	R-1, R-1A, R-2A, R-5 [and R-2D*]
3. CMRL – Compact Mixed Residential, Low	<mark>R-2D</mark> *, R-2M
4. CMRM – Compact Mixed Residential, Medium	R-3, R-3A
5. URH – Urban Residential, High	R-4, R-4A

* R-2D appears in both land use designations. Sponsors discussing including in STFR, not CMRL

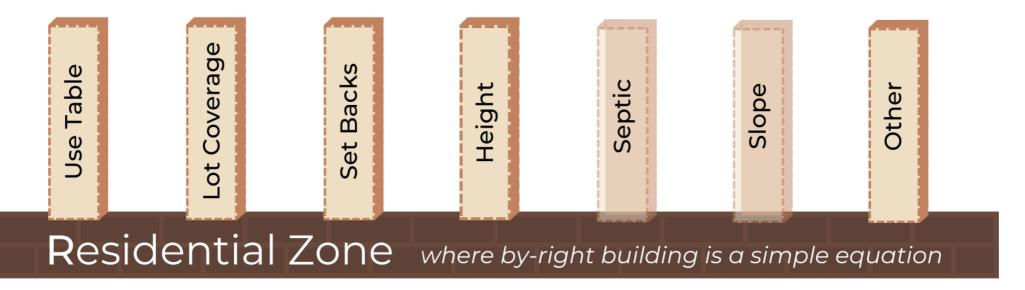
Land Use Designations (2040 LUP)



Zoning districts have many components.

VARIABLE FRAMEWORK

Every lot is unique, but building on your property doesn't have to be complicated. Compatible uses can be buildable by-right with clear variables that lay a strong foundation for building in the residential zone.



Anticipated Outcomes & Impacts

- **1. Zoning rules shape development** (new construction, rehab). Generally, property owners won't see immediate changes.
- 2. Smaller minimum lot sizes will allow **subdivision of parcels** (example: a 10,000 sf lot could become multiple new homes).
- 3. Allowing more housing types by-right, with less strict dimensional standards, will **reduce rezones and variances**.
- 4. More by-right development will also **reduce the time and cost associated with permitting** and entitlement approval.
- Property owners in Planned Unit Developments (PUDs), subdivisions with HOAs, condos, etc. remain governed by existing privately-enforced rules, many of which restrict denser development.

What would 'detached Multifamily' look like?



Unit lot subdivision project at 11th Ave and Cordova St., built 2021

ADN article: <u>https://www.adn.com/alaska-news/anchorage/2021/04/04/new-cottages-near-downtown-anchorage-seen-as-one-possible-solution-to-citys-housing-shortage/</u>

What about inclusion of manufactured & mobile homes?

Nobile Home (could also	Recreational	Tiny home (could also be

be a manufactured home)

Vehicle

а manufactured nome)

- HOME would allow mobile homes or manufactured homes that meet safety standards and ٠ have foundations to be placed on individual lots the same as other houses.
- HOME would allow mobile home parks to be located in more places, but would not change ٠ the standards requiring a minimum of 2 acres, internal streets, no access to outside streets, landscaping density restrictions, etc.
- HOME **would not** allow anyone to circumvent building codes, place unsafe structures on ٠ property, or use recreational vehicles as permanent housing. It would not allow someone to put a substandard structure that did not meet health/safety standards in your neighborhood.

Which new Commercial Uses may be allowed in current R3 and R4 zones?

- Health Services (CMRM, UH)
- Veterinary Clinics (CMRM, UH)
- Pet Retail and Services (UH)
- Amusement Establishment (UH)
- Fitness/Recl Sports Center (CMRM, UH)
- Food & Beverage Kiosk (CMRM, UH)
- Restaurant (CMRM, UH)
- Bar (site plan review in UH)

- Financial Institution (CMRM, UH)
- Office (CMRM, UH)
- General Personal Services (CMRM, UH)
- Convenience Stores (CMRM, UH; no longer conditional in former R3)
- General Retail (CMRM, UH)
- Grocery Store (CMRM, UH site plan in UH)
- Extended Stay lodgings (CMRM, UH)

Which Commercial Uses would continue to be prohibited in residential zones?

- Major Entertainment Facilities
- Animal Boarding/Shelters
- Golf courses
- Movie Theaters
- Nightclubs
- Motorized Sports Facilities
- Shooting Ranges
- Furniture Stores
- Marijuana Facilities

- Industrial Uses
- Recreational/Vacation Camps
- Manufacturing
- Commercial Food Production
- Vehicle Storage
- Impound Facility
- Junkyard
- Landfill
- (more noted in use table)

What happens with slope regulations?

5. ____Additional Slope Standards for lots in the LLR Large Lot Residential Zone

a. Lot and Site Reguirements

Except when development or subdivision is done through a special process or review, Table 21.04-3 applies in addition to the dimensional standards stated in table 21.06-1.

b. Bedrock

When one-third or more of required soils borings reveal bedrock at a depth of less than 16 feet on the lot or tract, lot and site requirements shall be determined as if the average slope were in the next steeper percentage range shown on the table in this subsection. Any required soil boring that does not extend to a depth of at least 16 feet shall be deemed for the purposes of this subsection to have encountered bedrock.

Average Slope of Lot (percent)	Minimum Lot Area (acres)	Minimum Lot Width (feet)	Maximum Lot <u>Coverage of All</u> Buildings (percent)	Coverage Impervious Surfaces (percent)
More than 30.00	<u>7.50</u>	<u>300</u>	<u>3</u>	<u>8</u>
25.0130.00	<u>5.00</u>	300	<u>5</u>	<u>10</u>
20.0125.00	<u>2.50</u>	<u>180</u>	<u>8</u>	<u>14</u>
20.00 or less	1	100	40	<u>20</u>
$\frac{\text{Average slope is}}{\underline{S} = I * L * 0.0023}$		e following formu	<u>a:</u>	
	val (20 feet or lean h of all contours	<u>ss)</u> on lot or tract in fe	<u>eet</u>	

Some Key Questions & Issues Raised in Staff Report, Presented to PZC March 18

- 1. Consistency with the Comprehensive Plan and 2040 Land Use Plan
 - Memo provided in response to staff report details sponsors' assertion, this <u>does</u> meet the intent of the Comprehensive Plan and 2040 Land Use Plan (*see memo for details*).
 - Sponsors agree that there may be needed amendments to the plan(s).
 - Sponsors requested in January that staff identify needed plan amendments.
- 2. What to do with low-density housing areas
 - (page 15-16) Moving to STFR zones may not be sufficient to address housing needs.
 - Staff proposes new consideration: allow 3 and 4-plexes in all neighborhoods, including with low-density detached housing?
- 3. Addressing physical hazards (slope, soil, etc.)
 - Sponsors propose these standards be applied <u>throughout the LLR zones</u>, where applicable.
 - Areas of environmental hazard may not be suitable for any housing, regardless of type.
- 4. Allowing commercial uses without residential requirements now in R3A, R4A
 - Proposed ordinance language retains (and excludes) the current commercial use types.
 - "Vertical" mixed use (same structure) is often infeasible; current requirements are a hindrance.
- 5. "Compatibility" with existing neighborhood developments
 - Key question: How do we balance and consider <u>everyone's</u> property rights?
 - Separating physical/environmental, infrastructure, economic, and aesthetic impacts.

Dimensional Standard Comparisons

What proposed changes in HOME would apply for properties in each existing zone, and what would stay the same

New Residential Zoning District – Single and Two Family Residential

Single and Two Family Residential (STFR)

"Purpose: Intended primarily for residential development with up to eight (8) dwelling units per acre. These areas generally have well-developed infrastructure and municipal services."

<u>Replaces</u>:

- R-1 Single Family Residential
- R-1A Single Family Residential (Larger Lot)
- R-2A Two-Family Residential (Larger Lot)
- R-5 Low Density Residential
- R-2D* Two-Family Residential

Anchorage 2040 Land Use Plan

LUP Designation: Single-family and Two-Family Neighborhoods



* R-2D appears in 2 land use designations. Sponsors discussing including in STFR, not CMRL

New Residential Zoning District – Single and Two Family Residential

Use(s)	Min. Lot Area	E E E E E E E E E E E E E E E E E E E		Front,	# Main Bldgs	Max. Height of Structures
New Zoning Distri	ct: STFR					
1-family attached All other uses	3,000 sf 6,000 sf	35' (40' on corner lot) 50'	40%	20', N/A / 5', 10' 20', 5', 10'	N/A 2	30′
Existing District: R-1						
Residential uses All other uses	6,000 sf	50′	40%	40% 20', 5', 10'		Principal: 30' Other: 12-25'
Existing District: R-14	4					
Residential uses All other uses	8,400 sf	70′	40%	20', 5', 10'	1 N/A	Principal: 30' Other: 12-25'
Existing District: R-24	4					
1-family attached 1-family detached 2-family	3,500 sf 7,200 sf 8,400 sf	60' 35' (or 40') 60'	40%	20', 5', 10' Other uses: 5', 5', 10'	1 1 N/A	Principal: 30' up to 2.5 or 3 stories Other: 12-25'
Existing District: R-5						
1-family or mobile home 2-family	7,000 sf 13,000 sf	50' 100'	30%	20', 5', 10'	1	Principal: 30' Other: 12-25'

* R-2D appears in 2 land use designations. Sponsors discussing including in STFR, not CMRL

What happens in R-1?

٠

What Changes

- Allows duplexes
- Allows two principal structures potential for "detached duplex" and cottage-style dwellings
- Allows single family attached unit, with minimum lot size equivalent to single family detached
- Mobile/manufactured home
 permitted

- Minimum lot size for single family detached (6000 sq ft)
- Minimum lot widths
 - Single family detached, 50 ft
 - Attached, 35 ft or 40 on corner
- Maximum height of structure
- Maximum lot coverage
- Front, side, rear setbacks
- Allows Accessory Dwelling Units (ADUs)

What happens in R-1A?

What Changes

- Allows duplexes
- Allows two principal structures potential for "detached duplex" and cottage-style dwellings
- Allows single family attached use, with minimum lot size equivalent to single family detached
- Minimum lot size reduced
 - Detached: 8,400 → 6,000 sq ft
 - Attached: 3,000 sq ft
- Minimum Width reduced
 - Detached: 70 \rightarrow 50 ft
 - No change for attached
- Mobile/manufactured home
 permitted

- Maximum height of structure
- Maximum lot coverage
- Front, side, rear setbacks
- Allows Accessory Dwelling Units (ADUs)

What happens in R-2A?

What Changes

- Allows two principal structures potential for "detached duplex" and cottage-style dwellings
- Allows single family attached use, with minimum lot size equivalent to single family detached
- Minimum lot size reduced
 - Detached: 7,200 → 6,000 sq ft
 - Duplex: 8,400 → 6,000 sq ft
 - Attached: 3,500 → 3,000 sq ft
- Minimum Width reduced
 - Detached: $60 \rightarrow 50$ ft
 - Duplex: $70 \rightarrow 50$ ft
 - No change for attached
- Mobile/manufactured home permitted

- Allows duplex, single family attached
- Maximum height of structure (except, removes 2.5 story limit)
- Maximum lot coverage
- Front, side, rear setbacks
- Allows Accessory Dwelling Units (ADUs)

What happens in R-5?

What Changes

- Allows two principal structures potential for "detached duplex" and cottage-style dwellings
- Allows single family attached use, with minimum lot size equivalent to single family detached
- Maximum lot coverage ($30\% \rightarrow 40\%$)
- Minimum lot size reduced
 - Detached: 7,000 → 6,000 sq ft
 - Duplex: 13,000 → 6,000 sq ft
- Minimum Width reduced
 - Duplex: $10 \rightarrow 50$ ft
 - Attached: 35 ft (40 on corner)

- Maximum height of structure
- Front, side, rear setbacks
- Mobile/manufactured home permitted
- Allows Accessory Dwelling Units (ADUs)

New Residential Zoning District – Compact Mixed Residential - Low

Compact Mixed Residential-Low (CMRL)

"Purpose: Intended primarily for residential development of up to 24 dwelling units per acre. These areas generally have well developed infrastructure and municipal services."

Replaces:

- (R-2D, as written in January draft)
- R-2M Mixed Residential District

Anchorage 2040 Land Use Plan

LUP Designation: Compact Mixed Residential-Low



* R-2D appears in 2 land use designations. Sponsors discussing including in STFR, not CMRL

New Residential Zoning District – Compact Mixed Residential - Low

Use(s)	Min. Lot Area	Eront Eront		# Main Bldgs	Max. Height of Structures	
New Zoning Distri	ct: CMRL					
1-family attached Townhouse All other uses	2,400 sf 6,000 sf 6,000 + 1,500 per unit over 4	24' (30' on corner lot) 50'	60%	20', N/A / 5', 10' 20', 5', 10'	More than one allowed	30′
Existing District: R	-2D* sho	wn here a	s written ir	n January draf	t; see note	below
1-family detached 1-family attached 2-family	7,200 sf 3,500 sf 8,400 sf	50' 35' (40' on corner lot) 50'	40%	20', N/A / 5', 10'	1 1 N/A	Principal: 30' up to 2.5 or 3 stories Other: 12-25'
Existing District: R	-2M					
1-family detached 1-family attached 2-family Townhouse Multi-family up to 8 plex Multi-family, scattered	6,000 sf 3,000 sf 6,000 sf 2,400 sf 7,200 sf 8,400 sf	50' 50' 35' (40' corner) 24' (30' corner) 50'	40% 40% 40% 60% 40% 40%	20', 5', 10' 20', NA (common lot line) 5', 10' 20, 10' (except 5' where allowed), 10'	More than one allowed	Principal: 30' up to 2.5 or 3 stories Other: 12-25'

* R-2D appears in 2 land use designations. Sponsors discussing including in STFR, not CMRL

What happens in R-2D? (if grouped with STFR)

What Changes

- Allows two principal structures potential for "detached duplex" and cottage-style dwellings
- Minimum lot size reduced for attached: 3,500 → 3,000 sq ft
- Minimum Width reduced
 - Detached: $60 \rightarrow 50$ ft
 - Duplex: 70 \rightarrow 50 ft
 - No change for attached
- Mobile/manufactured home permitted

- Allows duplex, single family attached
- Minimum lot sizes for single family detached, duplex
- Minimum lot widths
- Maximum height of structure (except, removes 2.5 story limit)
- Maximum lot coverage
- Front, side, rear setbacks
- Allows Accessory Dwelling Units (ADUs)

What happens in R-2D? (if grouped with CRML)

What Changes

- Allows housing with more than 2 units (3-plex, 4-plex, townhomes)
- Allows multiple principal structures *potential for cottage-style dwellings*
- Minimum lot size reduced for some:
 - Detached SF: 7,200 → 6,000 sq ft
 - Attached: 3,500 → 2,400 sq ft
 - Over 4 units: 6,000 + 1,500 per unit over 4
- Maximum lot coverage to 60%
- Minimum Width reduced
 - Attached: 35 (40 on corner) → 24 (30) ft
 - No change for single family detached
- Mobile/manufactured home
 permitted

- Allows duplex, single family attached
- Minimum lot size for duplex
- Minimum lot widths for detached
- Maximum height of structure (except, removes 2.5 story limit)
- Maximum lot coverage (townhomes)
- Front, side, rear setbacks
- Allows Accessory Dwelling Units (ADUs)

New Residential Zoning District – Compact Mixed Residental - Med.

Compact Mixed Residential-Medium (CMRM)

"Purpose: Intended primarily for residential development with up to fifty (50) dwelling units per acre. These areas generally have well-developed infrastructure and municipal services."

District Location Requirements:

Areas designated as Compact Mixed Residential Medium in Land Use Plan Map, or corresponding designation in a neighborhood or district plan."

Replaces:

- R-3
- R-3A

Anchorage 2040 Land Use Plan

LUP Designation: Compact Mixed Residential-Medium



New Residential Zoning District – Compact Mixed Residential – Med.

Use(s)	Min. Lot Area	Min. Width	Fron		# Main Bldgs	Max. Height of Structures
New Zoning Dist	rict: CMRM					
1-family attached Townhouse All other uses	2,000 sf 2,000 sf 6,000	20' (30' on corner lot) 50'	70%	20', N/A / 5', 10' 20', 5', 10'	More than one allowed	40′
Existing District: F	२-३					
1-family detached 1-family attached Townhouse 2-family 3+ units	6,000 sf 3,000 sf 2,400 sf 6,000 sf 6,000 sf + 1,000 per unit over 4	50' 20' (30' on corner lot) 50'	40% 40% 60% 40%	20', 5', 10' 20', N/A / 5', 10' 20', 5', 10' 10', 5' unless required 10', 20' unless alley: 10'	1 More than one allowed	35'
Existing District: F	R-3A					
Townhouse Multi-family Mixed-use	2,000 sf 6,000 sf + 1,000 per unit over 4	20' (30' on corner lot) 50'	60% 50%	20', NA (common lot line), 5', 10' 10' max 40', 5'+ 2' per 5' over 35' 20' unless alley: 10'	More than one allowed	35' 40', not to exceed 3 stories

What happens in R-2M?

What Changes

- Allows housing with more than 8 units, with increased dimensional standards for larger development
- Allows multiple principal structures *potential for cottage-style dwellings*
- Minimum lot size reduced for some:
 - Attached: 3,500 → 2,400 sq ft
 - Over 4 units: 6,000 + 1,500 per unit over 4
- Maximum lot coverage increased for most uses (40% → 60%)
- Mobile/manufactured home
 permitted

- Allows duplex, single family attached
- Minimum lot size for most uses
- Minimum lot widths for most uses
- Maximum height of structure (except, removes 2.5 story limit)
- Front, rear setbacks, and side setbacks for buildings <5,000 sf and under 5 units
- Allows Accessory Dwelling Units (ADUs)

New Residential Zoning District -Urban Residential - High

Urban Residential-High (URH)

"Purpose: Intended primarily for residential development of over 49 dwelling units per acre, with some limited non-residential uses for mixed use developments. These areas shall generally have well-developed infrastructure and municipal services.

District Location Requirements:

Areas designated or allowing R-4 or R-4A in Land Use Plan Map, or corresponding designation in a neighborhood or district plan."

Replaces:

- R-4
- R-4A

Anchorage 2040 Land Use Plan

LUP Designation: Urban Residential-High R-4, R-4A in Mixed-use areas



New Residential Zoning District – **Urban Residential – High**

Use(s)	Min. Lot Area	Min. Width	Max. Lot Cover	Setbacks Front, Side, Rear	# Main Bldgs	Max. Height of Structures
New Zoning Dist	rict: URH					
All uses	2,000 sf	No min.	No max.	0 or at least 5′ max 20′, 0 or at least 5′, 10′	More than one allowed	60′ Up to 90′ if Admin Site Plan Review
Existing District: F	२-4					
1-family detached 1-family attached Townhouse 3+ units	6,000 sf 3,000 sf 2,000 sf 6,000 sf	50' 35' (40' on corner lot) 20' (30' on corner lot) 50'	40% 40% 60% 60%	20', 10', 5' 10, N/A or 5', 10' 10', 5' + 1' per 5' over 35'; 10'	1 More than one allowed	35' 35' 45' 45'
Existing District: F	R-4A					
All uses	2,000 sf	Required per 21.08.030	N/A	0 or at least 5' max 20', 0 or at least 5', 10'	More than one allowed	60' Up to 90' if Admin Site Plan Review

What happens in R-3?

What Changes

- Allows some commercial uses, and mixed-use development
- Allows multiple principal structures *potential for cottage-style dwellings*
- Minimum lot size reduced for attached: 3,000 → 2,000 sq ft
- Minimum lot width reduced: 20 ft or 30 on corners
- Maximum building height $35 \rightarrow 40$ ft
- Maximum lot coverage increased for most uses: 50% → 70%
- Front setback increased for 3+ units:
 10 → 20 ft
- Side setback decreased for properties adjacent to lower density: 10 → 5 ft
- Mobile/manufactured home
 permitted

- Allows duplex, single family attached, multi-family
- Minimum lot size for most uses
- Minimum lot widths for most uses
- Front, side, and rear setbacks for most uses
- Allows Accessory Dwelling Units (ADUs)

What happens in R-3A?

What Changes

- Allows some commercial uses alone
- Allows multiple principal structures *potential for cottage-style dwellings*
- Minimum lot size reduced for 4+ units: 6,000 sq ft total
- Maximum building height for townhomes: 35 → 40 ft
- Maximum lot coverage increased for most uses: 50% → 70%
- Front setback increased for mixed use: 10 → 20 ft; no maximum
- Side setback decreased for properties adjacent to lower density: 10 → 5 ft
- Mobile/manufactured home permitted

- Allows duplex, single family attached, multi-family
- Allows mixed-use commercial
- Minimum lot size for smaller uses
- Minimum lot widths, except attached
- Maximum height for some uses (40 ft)
- Front, side, and rear setbacks for most uses
- Allows Accessory Dwelling Units (ADUs)

What happens in R-4?

What Changes

- Allows some commercial uses, and mixed-use development
- Allows multiple principal structures *potential for cottage-style dwellings*
- Minimum lot size reduced for most uses to 2,000 sq ft
- Maximum building height of most uses to 60 ft (90 ft w/ admin site plan)
- Minimum lot width unrestricted
- Maximum lot coverage unrestricted
- Front setback with maximum 20 ft
- Side setback not scaled with building height, decreases with firewall
- Mobile/manufactured home permitted

- Allows duplex, single family attached, multi-family
- Rear setbacks for all uses
- Allows Accessory Dwelling Units (ADUs)

What happens in R-4A?

What Changes

- Allows some commercial uses alone
- Allows multiple principal structures *potential for cottage-style dwellings*
- Minimum lot size reduced for all uses to 2,000 sq ft
- Mobile/manufactured home
 permitted

- Allows duplex, single family attached, multi-family
- Allows mixed-use commercial
- Minimum lot size unrestricted
- Minimum lot width unrestricted
- Maximum lot coverage unrestricted
- Maximum building height
- Front, side, and rear setbacks
- Allows Accessory Dwelling Units (ADUs)

New Residential Zoning District – Large Lot Residential

Large Lot Residential (LLR)

The LLR district is intended primarily for single- and two-family residential areas with gross densities of one housing unit or less per gross acre, and up to three dwelling units per acre in areas designated by approved district plans.

Replaces:

- R-6– Low-Density Residential
- R-7 Single-Family Residential (1/2 Acre)
- R-8 Low-Density Residential (4 Acres)
- R-9 Low-Density Residential (2 Acres)
- R-10 Low-Density Residential, Alpine/Slope

Anchorage 2040 Land Use Plan

LUP Designation: Large-lot Residential



New Residential Zoning District – Large Lot Residential

Use(s)	Min. Lot Area	Min. Width	Max. Lot Cover	Setbacks Front, Side, Rear	# Main Bldgs	Max. Height of Structures
New Zoning Distr	rict: LLR					
All uses	43,560 sf	120′	30′	25', 10', 20'	1	Principal: 35' Garage: 30' Other: 25'
Existing Districts:						
R-6 (1 acre) 1-family Duplex	43,560 sf 87,120 sf	100' 50'	30%	20', 5', 10'	1	Principal: 35' Garage: 30' Other: 25'
R-7 (0.5 acre) 1-family Duplex	20,000 sf 40,000 sf	120′	30%	25', 10', 20'	1	Principal: 35' Garage: 30' Other: 25'
R-8 (4 acre) 1-family Duplex	174,240 sf 261,360 sf	300′	5%	25', 15', 25'	1	Principal: 35' Garage: 30' Other: 25'
R-9 (2 acre) 1-family Duplex	87,120 sf 130,680 sf	180′	10%	25', 15', 25'	1	Principal: 35' Garage: 30' Other: 25'
R-10 (Alpine/slope) All uses	Defined in 21.04.020P2	(21.04.020P2)	10%	10', 25' or 50' if avg. slope exceeds 30%, 10'	1	Principal: 30' Garage: 25' Other: 18'

What happens in R-6?

What Changes

- Decrease minimum lot size for duplex (2 acre \rightarrow 1 acre)
- Increase minimum lot width to 120 ft
- Increase front setback 20 → 25 ft
- Increase side setback 5 → 10 ft
- Mobile/manufactured home
 permitted

- Allows duplexes
- 1 principal structure
- Minimum lot size for single family detached (1 acre / 43,560 sq ft)
- Maximum height of structure
- Maximum lot coverage
- Rear setbacks
- Allows Accessory Dwelling
 Units (ADUs)

What happens in R-7?

What Changes

- Increase minimum lot size
 - Single family: 20,000 → 43,560 sf
 - Duplex: 40,000 → 43,560 sf
- Increase minimum lot width to 120 ft
- Increase front setback 20 → 25 •
 ft
- Increase side setback $5 \rightarrow 10$ ft
- Mobile/manufactured home
 permitted

- Allows duplexes
- 1 principal structure
- Maximum height of structure
- Maximum lot coverage
- Rear setbacks
 - Allows Accessory Dwelling Units (ADUs)

What happens in R-8?

What Changes

- Decrease minimum lot size
 - Single family: 4 acres \rightarrow 1 acre
 - Duplex: 8 acres \rightarrow 1 acre
- Decrease minimum lot width to 120 ft
- Increase maximum lot coverage
- Decrease side setback 15 \rightarrow 10 ft
- Decrease rear setback 25 \rightarrow 20 ft
- Mobile/manufactured home permitted

- Allows duplexes
- 1 principal structure
- Maximum height of structure
- Front setback
- Allows Accessory Dwelling Units (ADUs)

What happens in R-9?

What Changes

- Decrease minimum lot size
 - Single family: 2 acres \rightarrow 1 acre
 - Duplex: 4 acres \rightarrow 1 acre
- Decrease minimum lot width to 120 ft
- Increase maximum lot coverage
- Decrease side setback $15 \rightarrow 10$ ft
- Decrease rear setback 25 \rightarrow 20 ft
- Mobile/manufactured home permitted

- Allows duplexes
- 1 principal structure
- Maximum height of structure
- Front setback
- Allows Accessory Dwelling Units (ADUs)

What happens in R-10?

What Changes

- Allow duplexes
- Minimum lot size standardized to 1 acre
- Increase maximum lot coverage
- Decrease minimum lot width to 120 ft
- Increase front setback 10 \rightarrow 25 ft
- Decrease side setback $15 \rightarrow 10$ ft
- Increase rear setback $10 \rightarrow 20$ ft
- Mobile/manufactured home permitted

- 1 principal structure
- Maximum height of structure
- Rules for slope, equivalent
 language to AMC 21.04.020P2
- Allows Accessory Dwelling Units (ADUs)
- Rules regarding slope and grade are relocated out of R-10 only, applies to <u>all</u> LLR-zoned properties on steep slopes

Proposed use table (Appendix A)

	TABLE 21.05-1: TABLE OF ALLOWED USES – RESIDED P = Permitted Use S = Administrative Site Plan Review C = Conditional Uses Uses allowed in the A, TA, and All other uses not															al Use and Ti					
Use Category	Use Type	[R-1]	[R-1A]	[R-2A]	STFR	[R-2D]	[R-2M]	CMRL	[R-3]	[R-3A]	CMRM	[R-4]	[R-4A]	HNU	[R-5]	[R-6]	[R-7]	[R-8]	[R-9]	<u>LLR</u>	[R-10]
			RESI	DENT	IAL U	ES															
Household Living	Dwelling, mixed-use							P		[P]	P	[P]	(P)	P							\square
	Dwelling, multifamily						[P / S]	P	[P]	[P]	P	[P]	[P]	P							
	Dwelling, single-family, attached			[P]	P	(P)	(P)	P	(P)	[P]	P	(P)	[P]	P							
	Dwelling, single-family, detached	[P]	[P]	[P]	P	(P)	[P]	P	[P]	[P]	P	[P]	[P]	P	[P]	[P]	[P]	[P]	[P]	P	[P]
	Dwelling, townhouse						[S]	<u>s</u>	[S]	[S]	<u>s</u>	[S]	(P)	P							
	Dwelling, two- family			[P]	P	[P]	[P]	P	[P]	[P]	P	[P]	[P]	P	[P]	[P]	[P]	[P]	[P]	P	
	Dwelling, mobile home				P			P			P			P	[P]					P	
	Manufactured home community				<u>c</u>		[0]	P	[0]		P	[C]	[C]	<u>c</u>	[C]					P	
Group Living	Assisted living facility (3-8 residents)	[P]	[P]	[P]	<u>P</u>	(P)	[P]	P	[P]	[P]	P	[P]	[P]	P	[P]	[P]	[P]	[P]	[P]	P	[P]
	Assisted living facility (9 or more residents)	[0]	[0]	[0]	c	[C]	[P]	P	[P]	[P]	P	[P]	[P]	P	[P]	[C]	[C]			c	
	Correctional community residential center																				